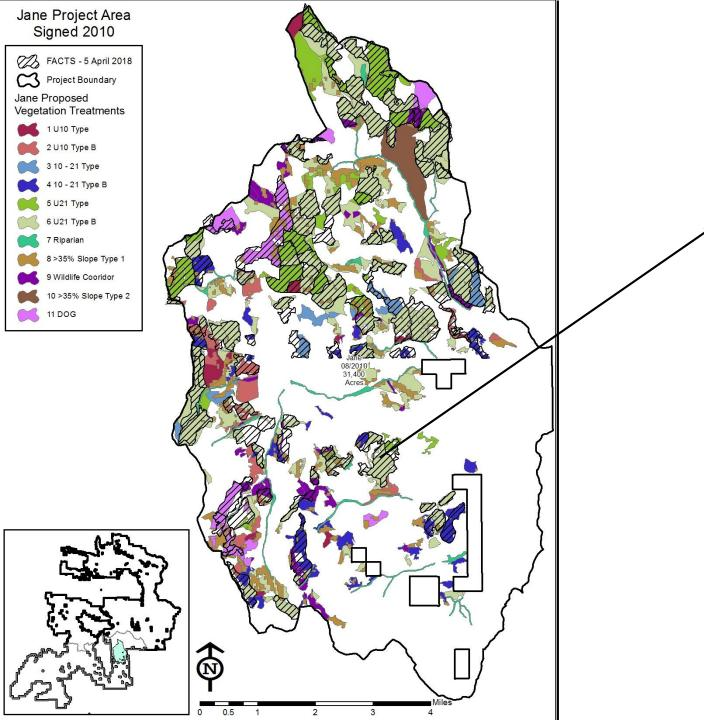


Project Areas with Signed NEPA Decisions on ECRD

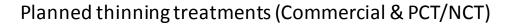
- Silvies Canyon
- Marshall Devine
- **Upper** Pine



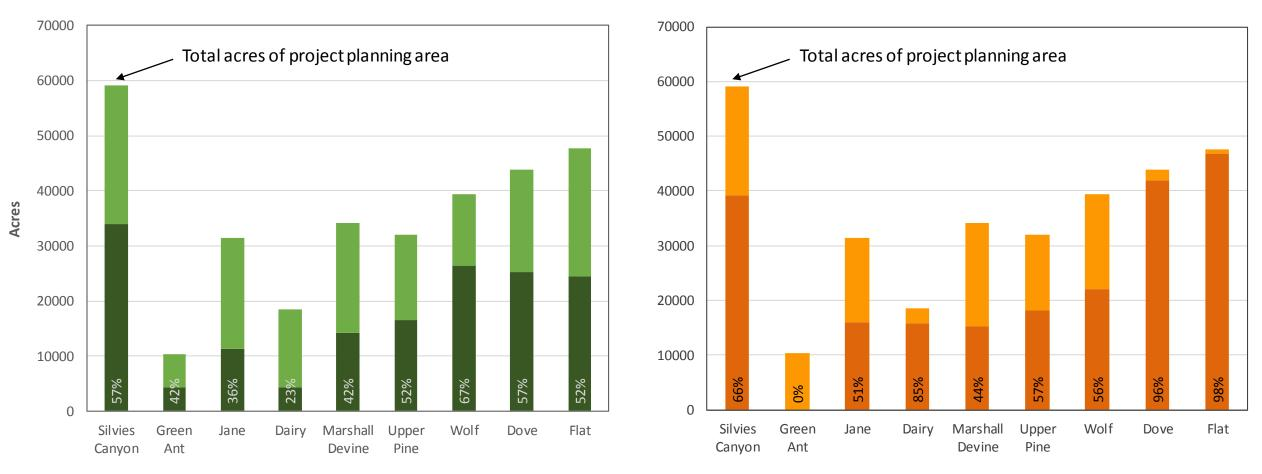
UNIT 95 – 149 ACRES <u>U21" Biomass Thin</u> -Commercial Thin -Precommercial Thin -Grapple or Hand Piling -Pile Burning

4 activities 596 acres of accomplishment 149 footprint acres

FOOTPRINT TREATMENT ACRES

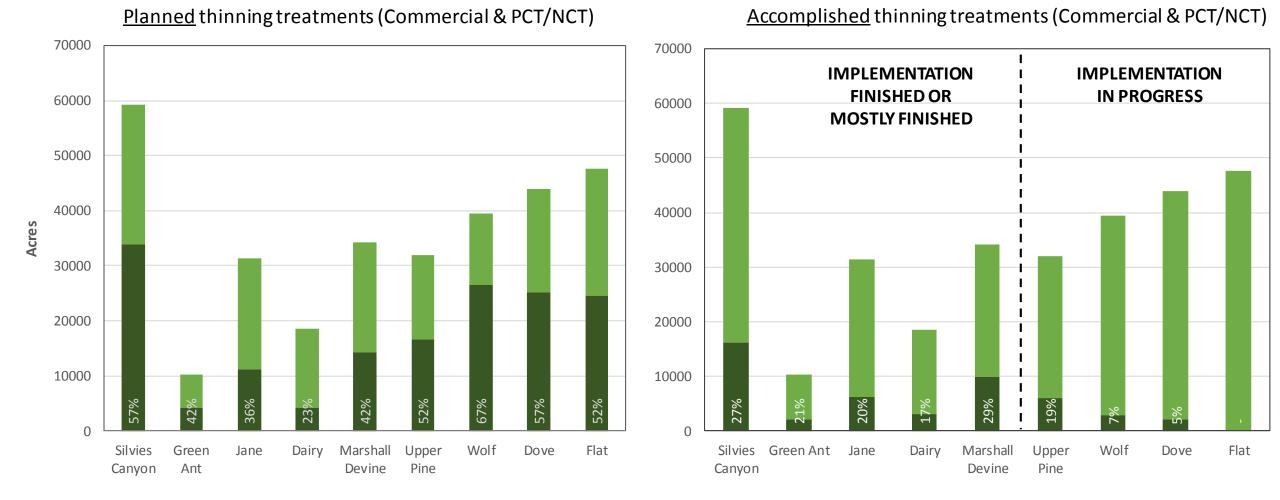


Planned burning treatments (Prescribed Fire)



3 Phases of Tracking: Planned, Accomplished, Completed Planned in NEPA vs. Planned in FACTS (Corporate database for tracking vegetation treatments)

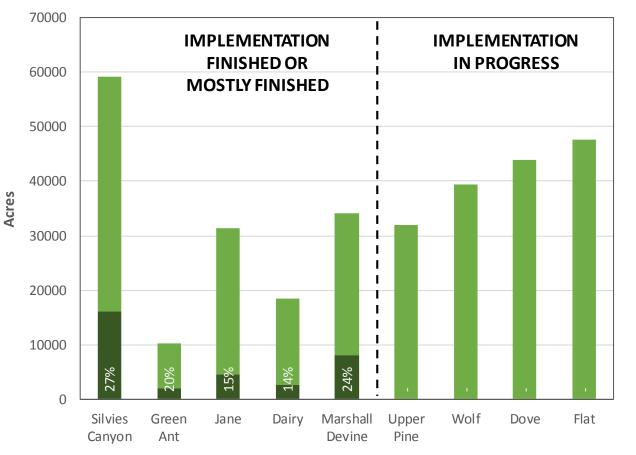
FOOTPRINT TREATMENT ACRES



3 Phases of Tracking: Planned, Accomplished, Completed Planned in NEPA vs. Planned in FACTS Accomplished: A contract has been awarded or internal funding has been obligated Completed: Work has been completed on the ground

FOOTPRINT TREATMENT ACRES

<u>Completed</u> thinning treatments (Commercial & PCT/NCT)



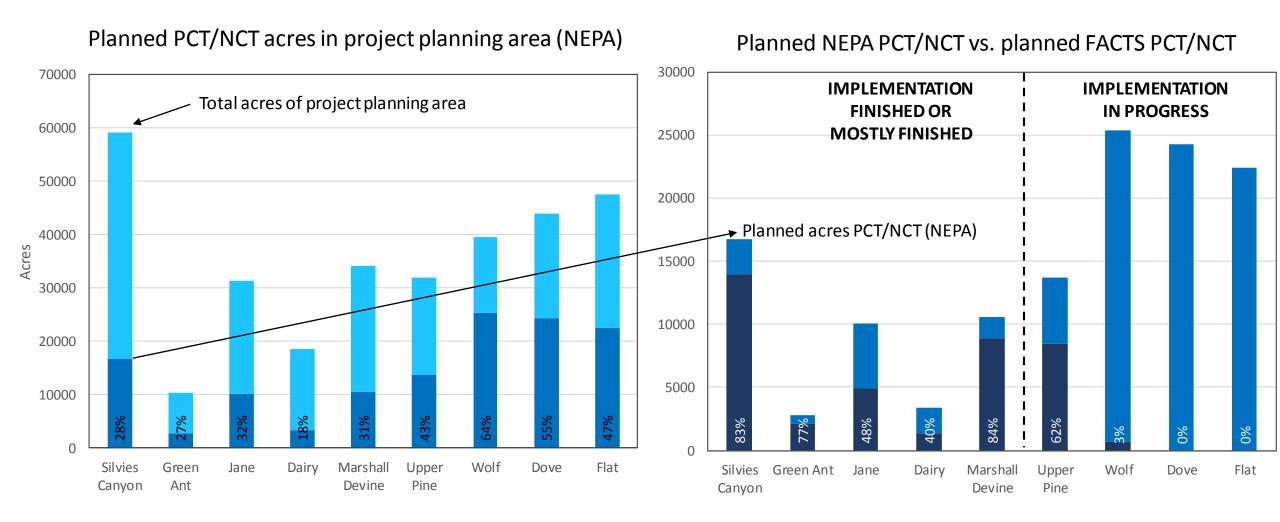
As of April 2018, within Accelerated Restoration Priority Project Areas, ECRD had successfully:

> Planned under NEPA – 160,831 acres Planned in FACTS – 53,003 acres Accomplished in FACTS – 48,705 acres Completed in FACTS – 33,577 acres

> Footprint acres of thinning treatments.

3 Phases of Tracking: Planned, Accomplished, Completed Planned in NEPA vs. Planned in FACTS Accomplished: A contract has been awarded or internal funding has been obligated **Completed:** Work has been completed on the ground

PRE-OR NON-COMMERCIAL THINNING ON ECRD



Not every acre that could be treated (under NEPA) needs to be treated

PRECOMMERCIAL THINNING TREATMENT ACRES

| Project | Decision Date | Project Status | NEPA Planned PCT (Acres) | NEPA Planned Restoration PCT (Acres)* | PCT Accomplished (Acres) | Restoration PCT Accomplished (Acres)* | Percent of Planned - Accomplished | Percent of Restoration Planned - Accomplished |
|-----------------|---------------|----------------|-----------------------------|---|-----------------------------|--|--------------------------------------|---|
| Silvies Canyon | 8/4/2003 | Completed | 16723 | 983 - 1157 | 10643 | 126 | 64% | 11 - 13% |
| Green Ant | 12/1/2009 | Completed | 2799 | 286 | 2146 | 0 | 77% | 0% |
| Jane | 8/16/2010 | Completed (?) | 10086 | 1031 - 1628 | 2826 | 512 - 533 | 28% | 33 - 50% |
| Dairy | 1/23/2012 | Completed | 3409 | 0 | 1127 | 0 | 33% | NA |
| Marshall Devine | 6/20/2012 | Completed | 10614 | 959 - 2286 | 8295 | 282 - 868 | 78% | 29 - 38% |
| Upper Pine | 9/23/2013 | In Progress | 13699 | 1447 - 2204 | 3533 | 19 - 766 | 26% | 1 - 35% |
| Wolf | 7/23/2015 | In Progress | 25341 | 5945 - 11279 | 0 | 22.3 | 0% | 0% |
| Dove | 5/30/2017 | Pending | 24283 | 11713 | 0 | 0 | 0% | 0% |
| Flat | 2/6/2018 | Pending | 22452 | 4292 | 0 | 0 | 0% | 0% |
| Soldier | 12/1/2017 | Pending | 2962 | 0 | 0 | 0 | 0% | 0% |

* Thinning in wildlife corridors accounts for upper end of acreage range. If thinning within wildlife corridors is not considered a "restoration" treatment, lower end of range applies.

Total acres "planned" (NEPA) for precommercial thinning on ECRD: 129,406 acres Total acres of precommercial thinning "accomplished" on ECRD: 28,570 acres